

Fisheries and Oceans Canada Pêches et Océans Canada

Ecosystems and Oceans Science Sciences des écosystèmes et des océans

Central and Arctic Region

Canadian Science Advisory Secretariat Science Advisory Report 2020/053

SCIENCE ADVICE ON LIMIT REFERENCE POINTS FOR NORTHERN SHRIMP (*PANDALUS BOREALIS*) AND STRIPED SHRIMP (*PANDALUS MONTAGUI*) IN THE EASTERN AND WESTERN ASSESSMENT ZONES



Top: Northern Shrimp (Pandalus borealis) *Bottom: Striped Shrimp* (Pandalus montagui) *Photo: Fisheries Oceans Canada, Newfoundland and Labrador Region.*

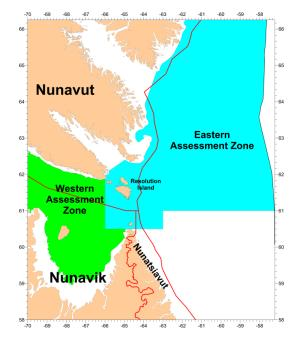


Figure 1. Eastern and Western Assessment Zones for shrimp fisheries in Arctic Region. Boundaries of the Nunavut, Nunavik and Nunatsiavut land claim areas are shown in red.

Context:

Fisheries and Oceans Canada's Fishery Decision-Making Framework Incorporating the Precautionary Approach describes a framework where reference points and harvest decision rules are used to make fisheries management decisions. The limit reference point (LRP) represents the stock status below which serious harm is likely occurring to the stock. The LRP is established based on biological criteria by Fisheries and Oceans Canada (DFO) Science. The Upper Stock Reference (USR) divides the Healthy Zone from the Cautious Zone and is established by DFO Resource Management in consultation with co-management partners, provincial and territorial governments, industry, and DFO Science, to enact harvest decision rules.

Since the reorganization of the Northern Shrimp (Pandalus borealis) and Striped Shrimp (P. montagui) surveys conducted in the Arctic Region in 2014, the joint DFO-Northern Shrimp Research Foundation survey has covered the Western Assessment Zone (WAZ) and Eastern Assessment Zone (EAZ) survey areas annually with the same ship and gear (DFO 2020a). LRPs for the WAZ were developed in 2013, however, the restart of the time series in 2014 means they are no longer valid (DFO 2018a). Data points acquired since the new survey began will therefore be used to establish new reference points for



the WAZ. Reference points will also be updated for the EAZ since the original points were calculated from only three surveys (Siferd 2015), which no longer correspond to the assessment area boundaries (DFO 2019a).

DFO Resource Management has requested that Science establish LRPs consistent with the Precautionary Approach (PA) framework for Northern Shrimp and Striped Shrimp in order to determine the point below which serious harm may be occurring to the stock (i.e., the Critical Zone), and propose an USR. This Science Advisory Report is from the May 12–13, 2020 Meeting on Science Advice on Limit Reference Points for Northern Shrimp, Pandalus borealis, and Striped Shrimp, Pandalus montagui, in the Eastern and Western Assessment Zones. Additional publications from this meeting will be posted on the <u>Fisheries and Oceans Canada (DFO) Science Advisory Schedule</u> as they become available.

SUMMARY

- The Precautionary Approach (PA) Framework for the Eastern Assessment Zone (EAZ) was
 established in 2009 on the basis of 3 years of survey data and the results of the *Precautionary Approach Workshop on Canadian Shrimp and Prawn Stocks and Fisheries*(DFO 2009b). The Western Assessment Zone (WAZ) PA Framework was deferred because
 of changes to the survey design in 2014 that reset the survey time series. The goals of this
 meeting were to establish the Limit Reference Point (LRP) and propose an Upper Stock
 Reference point (USR) for the WAZ and update the existing reference points for the EAZ.
- LRPs for Northern Shrimp (*Pandalus borealis*) and Striped Shrimp (*P. montagui*) in both the WAZ and EAZ are newly established as 40%, and the proposed USRs as 80%, of the geometric mean of the spawning stock biomass (SSB) index. These calculations are consistent with guidance in the DFO PA Policy.
- In the WAZ, the newly established LRPs for Northern Shrimp (4,100 t) and Striped Shrimp (12,300 t) are based on a 6-year time series (2014–2019). Similarly, a newly proposed USR is provided for each species (8,200 and 24,600 t, respectively).
- In the EAZ, the updated LRP for Northern Shrimp (increase to 15,800 from 6,800 t) and the proposed USR (increase to 31,600 from 18,200 t) are based on an 11-year time series (2009–2019). Re-calculation of the LRP and proposed USR for Striped Shrimp in the EAZ resulted in 3,100 t (increase from 2,300 t) and 6,100 t (no change), respectively.
- The LRPs and proposed USRs are based on the best available scientific information, but do not incorporate environmental or ecosystem factors into their calculations. Information pertaining to these metrics are lacking.
- The PA reference points for the WAZ and EAZ should be re-examined when a population model is developed or relationships between stock productivity and environmental or ecosystem factors are sufficiently developed to inform stock assessments.

BACKGROUND

Canadian Precautionary Approach Framework and Limit Reference Points

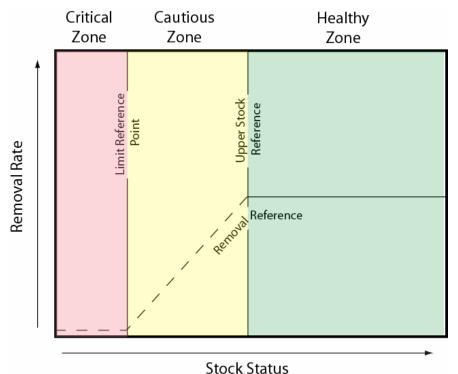
In 2009, Fisheries and Oceans Canada (DFO) published the <u>Sustainable Fisheries Framework</u> that provides the basis for ensuring Canadian fisheries are conducted in a manner which supports conservation and sustainability. The framework is comprised of a number of policies for the conservation and sustainable use of fisheries resources including "<u>A Fishery Decision-Making Framework Incorporating the Precautionary Approach</u>" (DFO 2009a). The Precautionary

Approach (PA) Policy applies where decisions on harvest strategies or harvest rates for a stock are taken to determine Total Allowable Catch (TAC) or other measures to control harvests. This is the case for Northern Shrimp (*Pandalus borealis*) and Striped Shrimp (*P. montagui*) stocks.

There are three components to the general decision framework for the PA:

- 1. Reference points and stock status zones;
- 2. Harvest strategy and harvest decision rules; and,
- 3. The need to take into account uncertainty and risk when developing reference points and developing and implementing decision rules.

The first component of the PA framework, reference points and status zones, is the subject of this advisory report. The PA is divided into three stock status zones: the Healthy, Cautious and Critical Zones (Figure 2). The Upper Stock Reference (USR) divides the Healthy Zone from the Cautious Zone and the Limit Reference Point (LRP) divides the Cautious Zone from the Critical Zone.





The LRP is defined as the stock status *below which serious harm is being done to the stock*. However, a challenge in setting an LRP is identifying the threshold of where and when '*serious harm*' occurs to the stock. This threshold is approximated based on the best available information, below which validation is exactly the situation to be avoided. LRPs are based on biological criteria and are established by DFO Science. In the Critical Zone, conservation/biological considerations are meant to be the primary drivers for management decision-making (as opposed to socio-economic factors) and there is to be no tolerance for preventable declines as the primary goal is to rebuild the stock out of the critical zone. Management actions pertaining to this zone are to promote stock growth and removals are to be kept to the lowest possible level regardless of the stock trajectory. When establishing an LRP, the guidelines advise choosing a stock metric that can account for changing productivity, generally the spawning stock biomass. An LRP should be determined by accounting for periods of high and low productivity over as long a time-series as possible, and based on the best information available on stock biology and fishery characteristics while acknowledging limitations of the data. However, in some cases there may be insufficient information on which to base choices of stock-specific precautionary reference points and harvest rules. In these instances, DFO has a guideline of 40% LRP and 80% USR. The PA Policy states:

"In cases where insufficient stock-specific information is available, these reference points may be considered as the best available guidance for management and for assessing the stock in relation to sustainability. Actual reference points for a stock may use other metrics and be set lower or higher than these references but should be demonstrably appropriate for the stock and be consistent with the intent of the PA."

Furthermore, while reference points should be reviewed periodically, neither the timeframe nor the triggers for review are specified in the PA Policy. Given that reference points have not been previously proposed for Northern Shrimp and Striped Shrimp in the Western Assessment Zone (WAZ; Figure 1) and that the current reference points in the Eastern Assessment Zone (EAZ) have been in place since 2009 (DFO 2009b), Resource Management has requested a review of the LRPs, and their rationales, to be carried out for these stocks.

Species Biology

Northern Shrimp is found in the Northwest Atlantic from Baffin Bay to the Gulf of Maine, while Striped Shrimp is found from Davis Strait south to the Bay of Fundy.

Both species of shrimp are protandric hermaphrodites. They function as males early in their lives then change sex and reproduce as females for the remainder of their lives. Females usually produce eggs once a year in the late summer-fall and carry them, attached to their abdomen, through the winter until the spring, when they hatch. Newly hatched shrimp spend three to four months as pelagic larvae. At the end of this period they settle at the bottom and take up the life style of the adults.

Recent research by Le Corre (2019, 2020) on the connectivity of management units via shrimp larval drift found that virtually the entire population of Northern Shrimp along the Canadian Atlantic coast (from Baffin Bay to the Scotian Shelf) is connected through larval drift processes with variable retention success in a given management zone. Also, larval drift was found to promote genetic homogeneity in areas with strong currents (Jorde et al. 2015). These findings improved our understanding of recruitment mechanisms and may in the future help to inform management of Canadian shrimp stocks.

Shrimp lifespan is uncertain but shrimp in the north are thought to live five to eight years. Growth rates and maturation are likely slower in the northern populations.

Fishery

The fishery began in the late 1970s in what is known as shrimp fishing area (SFA) 1. Exploratory fishing expanded into what is now the Davis Strait-East management unit (previously known as SFA 2) and then to areas southeast of Resolution Island in Hudson Strait. Quotas in these areas were based on fishery performance and not scientific survey data. In the mid-1990s, the fishery moved southeast of Resolution Island in SFA 2, where the main fishery

remains to date. Implementation of the Nunavut Agreement in 1999 shifted the main fishery east of the Nunavut Settlement Area.

Currently, the fishery in the EAZ and WAZ is managed by a TAC which is divided into individual quotas for 17 offshore licence holders and special allocations for Nunavut and Nunavik fishing interests. Changes to the management of the fishery in what were SFAs 2 and 3 created new SFAs and Management Units beginning with the 2013/14 fishing season (Figure 2). Nunavut Wildlife Management Board (NWMB) and Nunavik Marine Region Wildlife Board (NMRWB) advise on the allocation of quotas to Nunavut and Nunavik fishing interests, respectively. All fishing to date has been conducted by large vessels (> 100' overall length) with 100% At-Sea-Observer coverage.

Fishing gear in the EAZ and WAZ consists of single and, more recently, twin shrimp trawls requiring a minimum codend mesh size of 40 mm and separator grate (maximum 28 mm bar spacing). Since 2003, the management year has been April 1 to March 31. The fishing season is limited by the extent of sea ice, and is conducted between May and December in most years.

Northern Shrimp has been the main commercial species throughout the history of the shrimp fishery in this area. Historically, most of the harvest of Striped Shrimp occurred as by-catch in the directed Northern Shrimp fishery. Directed fishing for Striped Shrimp has become more important especially with quotas available in the Nunavut-West and Nunavik-West management units beginning with the 2013/14 fishing season.

Fishery catch per unit effort (CPUE) data are not considered to reflect stock status. Commercial fishing locations are not broadly distributed; fishing vessels target areas of high density. A mix of two shrimp species are disproportionally caught in the fishery and the composition of the two species in the catch determines which species is designated as directed, which biases CPUE calculations. Throughout the history of the fishery, economic factors (e.g., fuel prices, market price of shrimp) have influenced when and where the species are caught. In the EAZ, commercial vessel performance has changed over the years to target each species to achieve cleaner catches of just one species. Renewed effort in the WAZ is relatively recent. In some years, cleaner catches can be similarly achieved in the WAZ, however that varies in relation to the distribution of the two species.

ASSESSMENT

This is an assessment of LRPs for both Northern Shrimp and Striped Shrimp in the EAZ and WAZ (Figure 1). These two species have overlapping distributions, particularly in the Resolution Island area, resulting in an overlap of their fisheries. The total removal, both directed catch and by-catch, of each species is considered in the assessment.

DFO plans and the Northern Shrimp Research Foundation (NSRF) conducts annual surveys of the EAZ (Resolution Island Study Area; RISA-W, RISA-E and SFA 2EX) and WAZ (SFA 3) survey areas (Figure 3). Both species in the EAZ and WAZ were last assessed in 2019 (DFO 2019a) and updated in 2020 (DFO 2020a). Survey data in the EAZ are available for the period of 2006–2019, however, the first three years are not considered comparable with the rest of the series because of poor trawl performance, incomplete sampling coverage, and inconsistent timing, vessels, and gear (DFO 2018a). Therefore the first three years of data are excluded, and only 2009–2019 data are evaluated for the EAZ.

The WAZ (Figure 1) was surveyed biennially by DFO from 2007–2013. However, results could not be combined with the EAZ survey results because the surveys used different gear and occurred at different times of year. This prevented a comprehensive evaluation of the

distributions of shrimp and a more practical look at broader stock assessment over a larger spatial scale. In 2014, the NSRF was commissioned to take over the survey of the WAZ so that it is sampled in conjunction with the EAZ as a means to maintain consistent methods among management units. This action started a new time series for the WAZ. In 2019, the WAZ was surveyed for the sixth year in the new time series. The advice contained herein marks the first occasion that LRPs have been developed in the WAZ.

Fishable and female spawning stock biomass (SSB) indices from scientific surveys form the basis of this assessment. Fishable biomass is based on male and female shrimp from the surveys with a carapace length greater than 17 mm; this represents shrimp that are large enough to be retained in commercial trawls. SSB is based on all female shrimp from the surveys regardless of size. Fishery data are used to determine the observed exploitation rate index, calculated as catch from the reporting records (Canadian Atlantic Quota Report; CAQR) divided by the fishable biomass index from the same year. The potential exploitation rate index is calculated to represent the exploitation rate if the entire TAC is taken. Bootstrapped 95% confidence intervals are included for each of the indices.

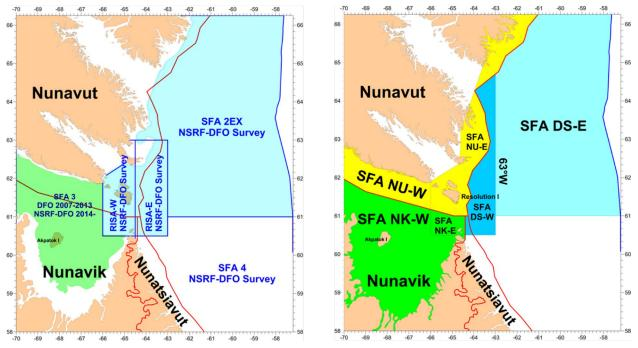


Figure 3. Locations of NSRF survey areas (left panel) within the Eastern (blue) and Western (green) Assessment Zones and the management units (right panel) referred to in this report. Shrimp Fishing Area (SFA), Exploratory (EX), Resolution Island Study Area (RISA), East (E), West (W), Nunavut (NU), Nunavik (NK) and Davis Strait (DS). Red lines show the borders of the Nunavut, Nunatsiavut and Nunavik Land Claims Areas.

For each assessment zone and shrimp fishery an LRP based on 30% and 40% of the SSB index was explored (Walkusz and Atchison 2020). Currently, a 30% LRP is being applied as a reference point by the Northwest Atlantic Fisheries Organization (NAFO) for the Northern Shrimp stock in SFA 1, which is adjacent to the EAZ. This was noted but not considered indepth during a two-day workshop in 2008 among DFO-Science, DFO-Resource Management, co-management partners and stakeholders in an attempt to establish LRPs in these shrimp fisheries (2009b). Additionally, LRPs and the USRs were adopted at 30% and 80%, respectively, of the geometric mean of female SSB for both Northern and Striped Shrimp in

other southern SFAs. The SSB was deemed to be a suitable proxy for B_{MSY} . The contributing factors leading to the use of 30 and 80% were three years of survey data (2006–2008) in Shrimp Fishing Area 2, and that it was consistent with the approach taken by NAFO. LRPs have since gone unchanged in the EAZ (Siferd 2015).

Adopting a 30% LRP as part of the 2020 process would be consistent with NAFO approach and how shrimp fisheries are managed in the Newfoundland and Labrador Region. However, the use of a 30% LRP is unsubstantiated for the WAZ and EAZ based on the best available scientific information for these particular fisheries (Walkusz and Atchison 2020). Furthermore, an LRP of 40% is suggested in the DFO PA Policy (DFO 2009a) for instances of data deficiency and uncertainty. Establishing LRPs based on 40% average SSB for the WAZ and the EAZ was determined to be the best way forward based on the information available and recent decreases in stock productivity in southern SFAs (e.g., SFAs 4–6, DFO 2019b; SFAs 13–15, DFO 2019c). Uncertainty remains with respect to biomass variability as it relates to environmental conditions (e.g., temperature). Patchy shrimp population distributions have led to occasional large catches and fluctuations and increased variance in biomass estimates for each of the assessment zones in different years. Other SFAs have longer data sets and can justify using 30% LRPs, while the WAZ and EAZ have shorter data sets, large fluctuations in biomass indices and a lack of stock trends. Furthermore, Striped Shrimp in the EAZ appear to have recovered from biomass levels equivalent to an SSB level near the 40% LRP; below this point the ability of the stocks to recover is unknown (DFO 2020b). Similarly, it is not known to what extent Northern Shrimp can recover from below their lowest recorded biomass levels (comparatively higher than Striped Shrimp in the EAZ). When the PA framework for the EAZ was initially established using 30% LRPs, the reference points were based on three years of data, the geographic area of SFA 2 and a different survey range. It was recommended that the initial EAZ PA framework be revised as soon as possible (DFO 2020b). One of the potential options would be to move to a dynamic LRP, which follows the pattern of the stock. Since information on shrimp stocks is limited in the WAZ and EAZ, a fixed LRP is recommended. The PA framework may be revised in the future when more data on variables affecting shrimp stocks in the WAZ and EAZ become available.

The recommended reference points follow DFO's PA Policy (2009a) and include new data to update existing LRPs in the EAZ and establish new LRPs in the WAZ. The geometric mean of SSB was used as a proxy for B_{MSY} . Furthermore, this framework suggests a starting point for calculating USRs. Accordingly, the LRPs and proposed USRs were calculated at 40% and 80%, respectively, of the geometric mean of SSB for both Northern and Striped Shrimp (Figures 4 and 5).

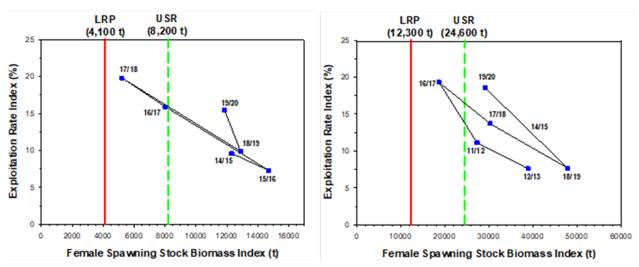


Figure 4. Newly established LRPs for Northern Shrimp (left) and Striped Shrimp (right) in the WAZ. The LRP (red line) is calculated as 40% of the geometric mean of the SSB index and the proposed USR (dashed green line) calculated as 80% of the geometric mean of the SSB index. Blue symbols are annual stock status values, numbers indicate the fishing season.

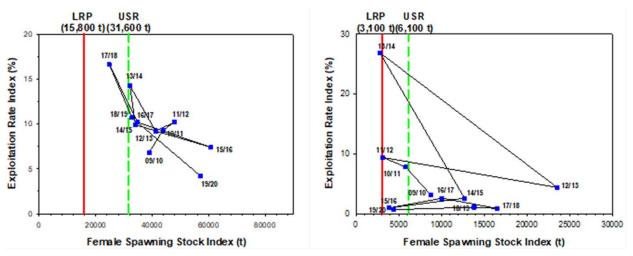


Figure 5. Updated LRPs for Northern Shrimp (left) and Striped Shrimp (right) in the EAZ. The LRP (red line) is calculated as 40% of the geometric mean of the SSB index and the proposed USR (dashed green line) calculated as 80% of the geometric mean of the SSB index. Blue symbols are annual stock status values, numbers indicate the fishing season.

Sources of Uncertainty

The sources of uncertainty that were not quantitatively incorporated into the establishment of LRPs for Northern and Striped Shrimp stocks in the WAZ and EAZ, include:

 Despite having data on temperature preferences of the two shrimp species, the distribution, availability and dynamics of preferred habitats is lacking. Future efforts should focus on moving towards an Ecosystem Approach to Fisheries Management to address knowledge gaps and drivers of stock variability, such as: larval drift related to the connectivity between management zones (stocks), habitat spatiotemporal variability, and ecosystem linkages (e.g., predator-prey interactions, oceanographic drivers). The lack of environmental information contributes to uncertainty.

- Given the short time series and the lack of observed trends, it is not feasible to identify periods of high productivity upon which to base reference points (as suggested in the DFO PA Policy).
- Trawls used in the survey are known to have a catchability less than one but the exact value is unknown. Therefore, the survey is an index of biomass and not an absolute estimate of the total biomass.
- Catch data are known; however, the total fishery-induced mortality is unknown (landed catch plus incidental mortality from trawling). Exploitation rates are a relative index rather than absolute.
- Survey of all stocks is completed in the middle of the fishing season. It is uncertain how much of the TAC has already been taken while the survey is ongoing. Results may be confounded by the timing of the survey and the concurrent level of harvest.
- It is uncertain to what extent these stocks have the capacity to recover from low levels of biomass. High biomass variability exhibited in these stocks can lead to their positioning within the proposed Cautious Zone of this PA framework. A longer time series and a better understanding of the drivers of stock variability may inform recovery potential.
- The stocks' natural mortality, including multi-species linkages, is currently unknown.
- Factors that may cause shrimp productivity to change are poorly understood within the WAZ and EAZ. For example, it is uncertain to what extent larval drift exists between these assessment zones, and to what extent shrimp productivity is impacted by their movements.
- Stocks of both species in both assessment zones exhibit relatively large inter-annual variability in biomass and no trends have been observed. The drivers leading to this variability are poorly understood.
- Northern and Striped Shrimp have populations spanning both assessment zones and their relative distributions are likely to change inter-annually. The stock structure of each species within and between assessment zones is unresolved. For example, it is possible there are multiple populations of the same species within a single assessment zone.
- DFO has recently discovered that a portion of what was previously identified as *P. montagui* from the Gulf and Scotian Shelf (Division 3PS) are in fact *Dichelopandalus leptocerus*. There remains uncertainty about whether this species has recently migrated to this area or may have been misidentified for several years. The same may be true in more northern areas including the WAZ and EAZ.

CONCLUSIONS AND ADVICE

The work described here represents new and updated science advice on reference points for the Northern and Striped Shrimp fisheries in the WAZ and EAZ. The advice is based on a traditional approach of calculating SSB from shrimp trawl surveys, and explores a time series of fishery-independent data. Data used to assess these fisheries are limited and highly variable, and currently no trends in stock status have been observed. Striped Shrimp in the EAZ have demonstrated an ability to recover from 40% of the SSB, the LRP, below which the ability of these stocks to recover is uncertain. Therefore, we recommend a PA consistent with DFO (2009a) that reflects insufficient stock-specific information: 40% LRP and 80% USR, with

respect to the geometric mean SSB index. These reference points represent the best available scientific information and constitute advice to management for assessing the stock in relation to sustainability.

In the WAZ, the newly established LRP and the proposed USR for Northern Shrimp and Striped Shrimp are based on a 6-year time series (2014–2019; Table 1). In the EAZ, the updated LRP and the proposed USR for Northern Shrimp and Striped Shrimp are based on an 11-year time series (2009–2019; Table 1).

Table 1. Established Limit Reference Points (LRPs) and proposed Upper Stock Reference points (USRs) for Northern Shrimp and Striped Shrimp in the Western Assessment Zone and Eastern Assessment Zone. Spawning stock biomass is reported in tonnes. Previous reference points are provided in parentheses.

Species	Western Assessment Zone		Eastern Assessment Zone	
	LRP	USR	LRP	USR
Northern Shrimp (<i>Pandalus borealis</i>)	4,100	8,200	15,800 (from 6,800)	31,600 (from 18,200)
Striped Shrimp (<i>Pandalus montagui</i>)	12,300	24,600	3,100 (from 2,300)	6,100 (no change)

The PA reference points for the WAZ and EAZ should be re-examined when a population model is developed or relationships between stock productivity and environmental or ecosystem factors are sufficiently developed to inform stock assessments.

OTHER CONSIDERATIONS

In general, management of key forage species, such as shrimp, under an ecosystem approach, requires the adoption of a conservative approach with lower fishing mortality reference points and higher biomass reference points than would be considered under a single species management approach.

In cases where insufficient stock-specific information is available, DFO's PA Policy (2009a) suggests reference points that may be considered as the best available guidance for management and for assessing the stock in relation to sustainability. The 40% LRP and 80% USR provided as guidance are the results of reviews and meta-analyses across a wide variety of fish stocks. However, it is uncertain to what extent this standard can be applied to shrimp fisheries. Here, 40% LRP and 80% USR of the geometric mean SSB index have been used to inform reference points for shrimp fisheries in the WAZ and EAZ without demonstrable validation of stock productivity. Indeed, most larvae released in any management area end up as functioning adults in another management area (in other words, most adults in any management area originated elsewhere; Le Corre et al. 2020). This in and of itself is evidence that the SSB index within an individual management area does not provide a defensible measure of the future health within any individual management area.

The PA reference points in both the WAZ and EAZ are based on the best available scientific information and need to be re-evaluated with new and/or alternative methodologies when data are available to corroborate the advice contained herein. Actual reference points for a stock may use other metrics and be set lower or higher than these references but should be justified for the

stock and consistent with the intent of the PA. Ideally, more robust LRPs and associated PA frameworks should be considered by Science and Resource Management when additional data are available.

LIST OF MEETING PARTICIPANTS

Name	Organization/Affiliation	
Christi Friesen	DFO – Fisheries Management, Central and Arctic Region	
Courtney D'Aoust	DFO – Resource Management, National Capital Region	
Chantelle Sawatzky	DFO – Science, Central and Arctic Region	
David Boguski (Chair)	DFO – Science, Central and Arctic Region	
Kevin Hedges	DFO – Science, Central and Arctic Region	
Chelsey Lumb (Rapporteur)	DFO – Science, Central and Arctic Region	
Jessica Mai (Rapporteur)	DFO – Science, Central and Arctic Region	
Joclyn Paulic	DFO – Science, Central and Arctic Region	
Justin Shead	DFO – Science, Central and Arctic Region	
Ross Tallman	DFO – Science, Central and Arctic Region	
Wojciech Walkusz	DFO – Science, Central and Arctic Region	
Manon Cassista Da-Ros	DFO – Science, Maritimes Region	
Brittany Beauchamp	DFO – Science, National Capital Region	
Susan Thompson	DFO – Science, National Capital Region	
Katherine Skanes	DFO – Science, Newfoundland an Labrador Region	
Krista Baker	DFO – Science, Newfoundland and Labrador Region	
Hugo Bourdages	DFO – Science, Quebec Region	
Eric Pedersen	Concordia University – Biology	
Frankie Jean-Gagnon	Nunavik Marine Region Wildlife Board	
Amber Giles	Nunavut Wildlife Management Board	

SOURCES OF INFORMATION

This Science Advisory Report is from the May 12–13, 2020 Meeting on Science Advice on Limit Reference Points for Northern Shrimp, *Pandalus borealis*, and Striped Shrimp, *Pandalus montagui*, in the Western and Eastern Assessment Zones. Additional publications from this meeting will be posted on the <u>Fisheries and Oceans Canada (DFO) Science Advisory Schedule</u> as they become available.

- DFO. 2009a. <u>A fishery decision-making framework incorporating the precautionary approach</u>. [online]. [accessed June 2020].
- DFO. 2009b. <u>Proceedings of the Precautionary Approach Workshop on Shrimp and Prawn</u> <u>Stocks and Fisheries; November 26-27, 2008</u>. DFO Can. Sci. Advis. Sec. Proceed. Ser. 2008/031.

- DFO. 2018a. <u>Update of stock status indicators for Northern Shrimp</u>, <u>Pandalus Borealis</u>, and <u>Striped Shrimp</u>, <u>Pandalus montagui</u>, in the Western and Eastern Assessment Zones, <u>February 2018</u>. DFO Can. Sci. Advis. Sec. Sci. Resp. 2018/012.
- DFO. 2018b. Integrated Fisheries Management Plan (IFMP): Northern shrimp and striped shrimp – Shrimp fishing areas 0, 1, 4-7, the Eastern and Western Assessment Zones and North Atlantic Fisheries Organization (NAFO) Division 3M. Fisheries and Oceans Canada, Ottawa, ON. 84 p.
- DFO. 2019a. <u>Assessment of Northern Shrimp</u>, <u>Pandalus borealis</u>, and Striped Shrimp, <u>Pandalus</u> <u>montagui</u>, in the Eastern and Western Assessment Zones, February 2019</u>. DFO Can. Sci. Advis. Sec. Sci. Advis. Rep. 2019/011.
- DFO. 2019b. <u>An Assessment of Northern Shrimp (Pandalus borealis) in Shrimp Fishing Areas</u> <u>4– 6 and of Striped Shrimp (Pandalus montagui) in Shrimp Fishing Area 4 in 2018</u>. DFO Can. Sci. Advis. Sec. Sci. Advis. Rep. 2019/027.
- DFO. 2019c. <u>Assessment of Northern Shrimp on the Eastern Scotian Shelf (SFAs 13-15)</u>. DFO Can. Sci. Advis. Sec. Sci. Advis. Rep. 2019/013.
- DFO. 2020a. <u>Update of stock status indicators for Northern Shrimp</u>, *Pandalus borealis*, and <u>Striped Shrimp</u>, *Pandalus montagui*, in the Western and Eastern Assessment Zones, <u>January 2020</u>. DFO Can. Sci. Advis. Sec. Sci. Resp. 2020/014. (Erratum: February 2020)
- DFO. 2020b. <u>Proceedings for the regional peer-review meeting on Science Advice on Limit</u> <u>Reference Points for Northern Shrimp</u>, *Pandalus borealis*, and Striped Shrimp, *Pandalus* <u>montagui</u>, in the Western and Eastern Assessment Zones; May 12–13, 2020. DFO Can. Sci. Advis. Sec. Proceed. Ser. 2020/024.
- Jorde, P.E., Søvik, G., Westgaard, J.I. et al. 2015. Genetically distinct populations of northern shrimp, *Pandalus borealis*, in the North Atlantic: adaptation to different temperatures as an isolation factor. Mol Ecol. 24(8): 1742–1757.
- Jorde, P.E., Søvik, G., Westgaard, J.I., Albretsen, J., Andre, C., Hvingel, C., Johansen, T., Sandvik, A.D, Kingsley, M., And Jørstad, N.E. 2015. Genetically distinct populations of northern shrimp, Pandalus borealis, in the North Atlantic: adaptation to different temperatures as an isolation factor. Mol Ecol. 24(8): 1742–1757.
- Le Corre, N., Pepin, P., Han, G., Ma, Z., and Snelgrove, P.V.R. 2019. Assessing connectivity patterns among management units of the Newfoundland and Labrador shrimp population. Fish. Oceanogr. 28(2): 183–202.
- Le Corre, N., Pepin, P., Burmeister, A., Walkusz, W., Skanes, K., Wang, Z., Brickman, and D., Snelgrove. P.V.R. 2020. Larval connectivity of Northern Shrimp (*Pandalus borealis*) in the northwest Atlantic. Can. J. Fish. Aqua. Sci. 77 : 1332–1347.
- Siferd, T.D. 2015. <u>2015 Assessment of Northern Shrimp (*Pandalus borealis*) and Striped Shrimp (*Pandalus montagui*) in the Eastern and Western Assessment Zones (SFAs Nunavut, Nunavik and Davis Strait). DFO Can. Sci. Advis. Sec. Res. Doc. 2015/010. v + 70 p.</u>
- Walkusz, W., and Atchison, S. 2020. <u>Information in support of establishing new Limit Reference</u> <u>Points for Northern Shrimp (*Pandalus borealis*) and Striped Shrimp (*Pandalus montagui*) <u>stocks in the Western Assessment Zone and updating the existing Limit Reference Points</u> <u>for the Eastern Assessment Zones</u>. DFO Can. Sci. Advis. Sec. Res. Doc. 2020/072. iv + 26 p.</u>

THIS REPORT IS AVAILABLE FROM THE:

Center for Science Advice (CSA) Ontario and Prairie Region Fisheries and Oceans Canada 501 University Crescent Winnipeg, Manitoba R3T 2N6

Telephone: 204-983-5131 E-Mail: <u>xcna-csa-cas@dfo-mpo.gc.ca</u> Internet address: <u>www.dfo-mpo.gc.ca/csas-sccs/</u>

ISSN 1919-5087 © Her Majesty the Queen in Right of Canada, 2020



Correct Citation for this Publication:

DFO. 2020. Science Advice on Limit Reference Points for Northern Shrimp (*Pandalus borealis*) and Striped Shrimp (*Pandalus montagui*) in the Eastern and Western Assessment Zones. DFO Can. Sci. Advis. Sec. Sci. Advis. Rep. 2020/053.

Aussi disponible en français :

MPO. 2020. Avis scientifique sur les points de référence limites pour la crevette nordique (Pandalus borealis) et la crevette ésope (Pandalus montagui) dans les zones d'évaluation est et ouest. Secr. can. de consult. sci. du MPO, Avis sci. 2020/053.